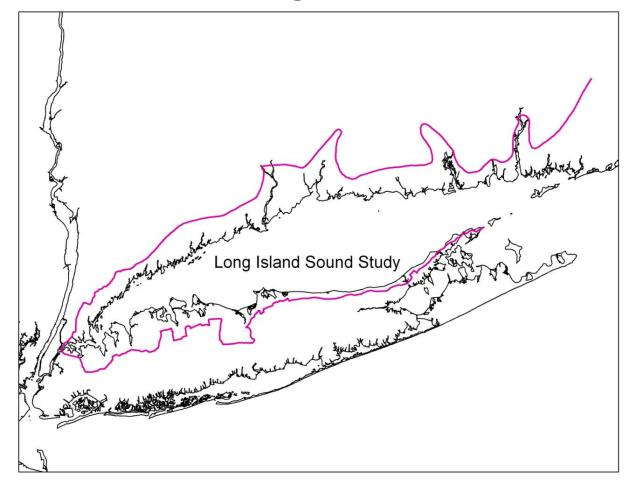
A PARTNERSHIP TO RESTORE AND PROTECT THE SOUND

Crab Meadow Huntington, NY

Victoria O'Neill Long Island Sound Study Habitat Restoration Coordinator NYS Department of Environmental Conservation/ New England Interstate Water Pollution Control Commission

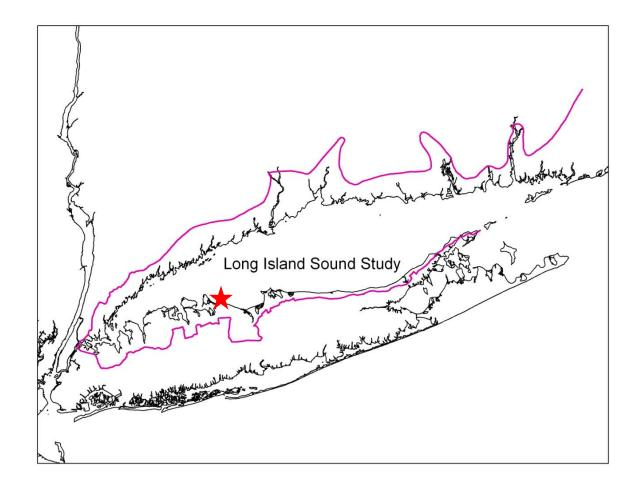
A PARTNERSHIP TO RESTORE AND PROTECT THE SOUND

Where and What is Long Island Sound?



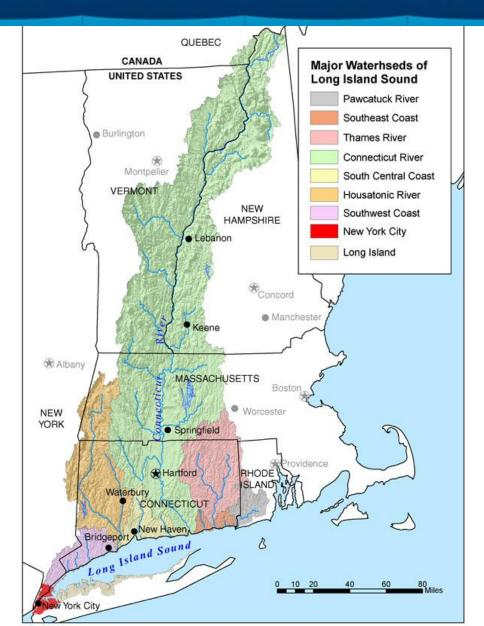
A PARTNERSHIP TO RESTORE AND PROTECT THE SOUND

• Where and What is Long Island Sound?



A PARTNERSHIP TO RESTORE AND PROTECT THE SOUND

Where and What is Long Island Sound?



- Why do we care about Long Island Sound (LIS)?
 - It is an estuary!
 - Over 1,200 species of invertebrates, 170 species of fish, and dozens of species of migratory birds live all or part of the year within LIS estuary
 - LIS coastal community home to over 4 million people;
 LIS watershed home to 9 million people
 - LIS heavily used for transportation, commercial fishing and shellfishing, and recreation
 - Ability to support all of these activities in LIS generates about \$8.5 billion annually in the regional economy
 - 1987 Congress designated LIS as an *Estuary of National* Significance

- What is the Long Island Sound Study (LISS)?
 - Formed in 1985
 - A partnership of the Environmental Protection
 Agency (EPA), New York, and Connecticut
 - A bi-state partnership consisting of federal and state agencies, user groups, concerned organizations, and individuals dedicated to restoring and protecting the Sound.
 - One of 28 National Estuary Programs (NEPs)

A PARTNERSHIP TO RESTORE AND PROTECT THE SOUND

- What are the goals of the LISS?
 - Comprehensive Conservation Management Plan (CCMP) created in 1994 (*currently under revision for release in 2015*)
 - Goal: Protect and improve the health of LIS while ensuring compatible human uses within the Sound ecosystem
 - Focuses on environmental issues that are Soundwide and require a bi-state remedial effort



Hempstead Harbor





Sunken Meadow State Park

Alley Pond Park

- Top Issues of LISS CCMP:
 - Low dissolved oxygen (hypoxia)
 - Toxic contamination
 - Pathogen contamination
 - Floatable debris
 - Living resources and habitat management
 - Land use and development
 - Public involvement and education



Great Gull Island

A PARTNERSHIP TO RESTORE AND PROTECT THE SOUND

LISS Work Groups

- Five State/EPA TMDL Work Group
- Habitat Restoration Work Group
- Nonpoint Source Pollution & Watersheds Work
 Group
- Sentinel Monitoring Work Group
- Stewardship Initiative Work Group

What is the Stewardship Initiative?

- In 2006, Congress created the LIS Stewardship Initiative to help protect the diverse plants and animals that live in or near the estuary
- Stewardship Initiative ensures that local people have access to the important natural areas that make the Sound a great place to live
- The associated bi-state work group identified 33 inaugural Stewardship Areas around the Sound

A PARTNERSHIP TO RESTORE AND PROTECT THE SOUND

Stewardship Atlas

FOR MAPS AND SITE INFORMATION VISIT www.LISStewardship Atlas.net

HIKE, BIKE, FISH, KAYAK, BIRD, SWIM, RIDE THROUGH A NETWORK OF 33 MAGNIFICENT STEWARDSHIP AREAS* AROUND THE SOUND

- 1 Barn Island, Stonington, CT
- 2 Rehers Island, NY
- 3. Bluff Point Groton, CT
- 4 Great Neck-Goshen Point; Waterford, CT
- Pattagansett Marshes & Watts Island, Bast Igmie, CT
- 6 Rocky Neck, East lymie, CT
- 2 Lower Connecticut River, Various locations, CT
- 8. Duck Island, Westbrook, CT

- 9. Hammionasset Bleach, Madison, CT
- 10. Relikner Island, Guilford, CT
- 11. Quinnipiac River, New Haven, CT
- 12 West Rock Ridge, Hamiden, Bethany, Woodbridge, & New Haven, CT
- 13. Sandy Point, West Haven, CT
- 14. Charles Island, Milford, CT
- 15. Milford Point & Wheeler, Milford, CT
- 16. Great Meadows Stratford, CT
- 17. Sherwood Island, Westport, CT

- 18. Norwalk Harbor, Norwalk, CT
- 19. Norwalk Islands, Norwalk, CT
- 20. Edith G. Read & Marshlands, Rye, NV
- 21. Huddeberry- Davids Islands & Pelham Bay, Bronx & New Rochelle, NY
- 22. Alley Pond, Queens, NY
- 23. Manhasset Bay, Great Neck, Manhasset, & Port Washington, NY
- 24. Hempstead Harbor, Hempstead, NY
- 25. Oyster Bay, Oyster Bay, NY

- 26 Boyd Neck, Lloyd Harbor, NV
- 27. Crab Meadow, Huntington, NY
- 28. Nissequogue River, Smithtown, NV
- 29. Stony Brook Harbor, Stony Brook, NY
- 30 Mt Shai-Port Jelferson Harbors, Mt Shai & Port Jelferson, NY
- 31 Shoreham-Wading River, Wading River, NY
- 32 Hallock State Park, Jam esport & Mattituck, NV
- 33. Plum & Gull Islands Southhold, NY

A PARTNERSHIP TO RESTORE AND PROTECT THE SOUND

Stewardship Atlas

FOR MAPS AND SITE INFORMATION VISIT www.LISStewardship Atlas.net

HIKE, BIKE, FISH, KAYAK, BIRD, SWIM, RIDE THROUGH A NETWORK OF 33 MAGNIFICENT STEWARDSHIP AREAS* AROUND THE SOUND

- 1 Barn Island, Stonington, CT
- 2 Rehers Island, NY
- 3. Biulf Point Groton, CT
- 4 Great Neck-Goshen Point; Waterford, CT
- Pattaganzett Marshes & Watts Island, East lymie, CT
- 6 Rocky Neck, East lymie, CT
- 2 Lower Connecticut River, Various locations, CT
- 8. Duck Island, Westbrook, CT

- 9. Hammionasset Bleach, Madison, CT
- 10. Relikner Island, Guilford, CT
- 11. Quinnipiac River, New Haven, CT
- 12 West Rock Ridge, Hamiden, Bethany, Woodbridge, & New Haven, CT
- 13. Sandy Point, West Haven, CT
- 14. Charles Island, Milford, CT
- 15. Milford Point & Wheeler, Milford, CT
- 16. Great Meadows Stratford, CT
- 17. Sherwood Island, Westport, CT

- 18. Norwalk Harbor, Norwalk, CT
- 19. Norwalk Islands, Norwalk, CT
- 20. Edith G. Read & Marshlands, Rye, NV
- 21. Huddleberry- Davids Islands & Pelham Bay, Bronz & New Rochelle, NY
- 22. Alley Pond, Queens, NY
- 23. Manhasset Bay, Great Neck, Manhasset, & Port Washington, NV
- 24. Hempstead Harbor, Hempstead, NY
- 25, Oyster Bay, Oyster Bay, NY

- 26 Hourt Neck, Lloyd Hachor, NV
- 27 Crab Meadow; Huntington, NY
- 28. Nissequogue River, Smithtown, NV
- 29. Stony Brook Harbor, Stony Brook, NY
- 30 Mt Shai-Port Jelferson Harbors, Mt Shai & Port Jelferson, NY
- 31 Shoreham-Wading River, Wading River, NY
- 32 Hallock State Park, Jam esport & Mattituck, NV
- 33. Plum & Gull Islands Southhold, NY

A PARTNERSHIP TO RESTORE AND PROTECT THE SOUND

Within Each Stewardship Area can be several Stewardship Sites

•Stewardship sites are places of significant ecological value because they are:

(1.) *rare* within the regional landscape (e.g. maritime forest, sandplain grassland, Atlantic white cedar swamp)

(2.) *exemplar* of a LIS-landscape/habitat type(s) (e.g., unditched tidal marsh + other habitats)

(3.) provides *rare species habitat* including (a.) *critical habitat* for targeted species (e.g., saltmarsh sparrow breeding area); (b.) supports *significant* population(s) of a single high priority species; (c.) protects an <u>assemblage</u> of rare species;

A PARTNERSHIP TO RESTORE AND PROTECT THE SOUND

Focal Signature Habitats/Landscapes

Beaches & Dunes

- Coastal grasslands
 - •Maritime & Coastal forests
 - •Islands
 - Intertidal flats

Rocky shoreline



•Coastal Rivers & Streams (Riverine Migratory Corridors)

•Tidal Wetlands



Flax Pond-Stony Brook Harbor



Sunken Meadow State Park

Caumsett State Park

A PARTNERSHIP TO RESTORE AND PROTECT THE SOUND

Stewardship Area: Crab Meadow Stewardship Site: Crab Meadow Wetlands & Beach

•#27 LISS Stewardship Area



A PARTNERSHIP TO RESTORE AND PROTECT THE SOUND

Focal Signature Habitats/Landscapes Crab Meadow Wetlands & Beach

Beaches & Dunes

•Coastal grasslands

Maritime & Coastal forests

•Islands

Intertidal flats

Rocky shoreline



•Coastal Rivers & Streams (Riverine Migratory Corridors)

•Tidal Wetlands





A PARTNERSHIP TO RESTORE AND PROTECT THE SOUND

Crab Meadow Wetlands & Beach Ecological Importance

•Contains one of the few large areas of undeveloped salt marsh (approx. 300 acres) on the North Shore of Long Island and is a productive area for finfish, shellfish, and crustaceans.

•Provides nesting and feeding habitat for piping plover and least tern and feeding grounds for herons, egrets, gulls, plovers, sandpipers, and northern harrier throughout much of the year.

•The tidal creek channels serve as nursery and feeding areas for many species, and as conveyors of organic matter and nutrients from the marsh into the Sound.

•NYS Department of State Significant Coastal Fish & Wildlife Habitat



A PARTNERSHIP TO RESTORE AND PROTECT THE SOUND





Threatened & Endangered Birds



A PARTNERSHIP TO RESTORE AND PROTECT THE SOUND

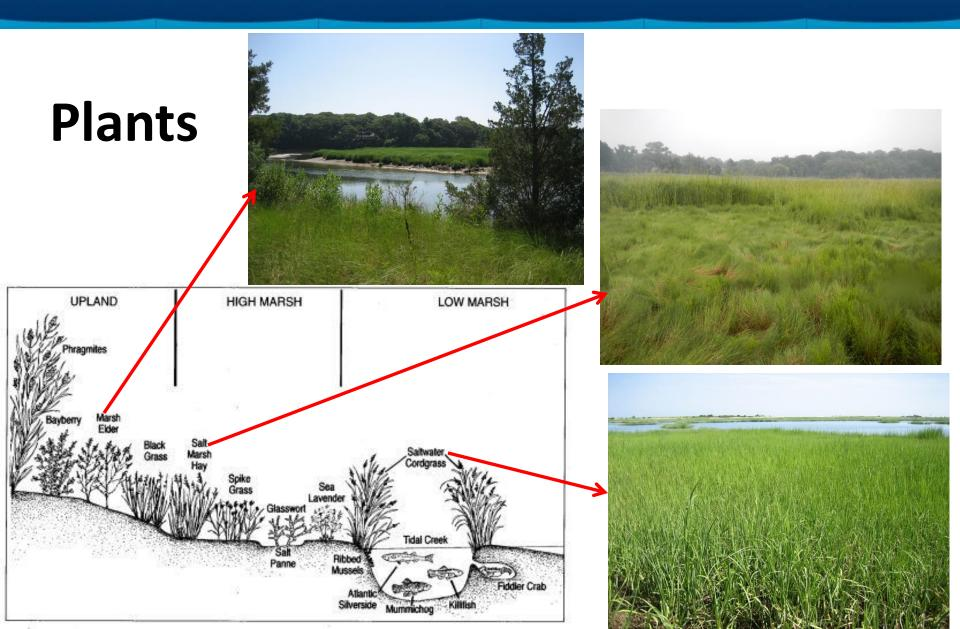
Finfish, Shellfish, & Crustacean







Photo courtesy of NOAA



A PARTNERSHIP TO RESTORE AND PROTECT THE SOUND

Questions??

Victoria O'Neill Long Island Sound Study Habitat Restoration Coordinator NYS Department of Environmental Conservation/ New England Interstate Water Pollution Control Commission Phone: 631.444.0441 Email: vaoneill@gw.dec.state.ny.us

Photo by Sean O'Neill